AS PER THE STREET VENDORS (PROTECTION OF LIVELIHOOD AND REGULATION OF STREET VENDING) ACT, 2014

# STREET VENDING PLAN FOR THE CITY OF 'PQR'

**Whereas**, the Parliament has enacted the Street Vendors (Protection of Livelihood and Regulation of Street Vending) Act, 2014 to protect the rights of urban street vendors and to regulate street vending activities;

**And Where As,** sub-section (1) of section 21 of the said Act cast duty upon every local authority to prepare a plan, in consultation with the Planning Authority and on the recommendation of the town vending committee, to promote the vocation of street vendors;

The local body of **PQR** (fictitious name) has formulated the following street vending plan for the area under its control, in consultation with the Town Vending Committee and the Planning Authority and submitted it to the Government for final sanction.

The Government has published the draft plan submitted by the local body inviting objections and suggestions vide notification number *xyz* dated *abc*.

After receiving the objections and suggestions and after a detailed examination of the issues and points raised in those objections and suggestions, the government has now finalized the street vending plan for the city of **PQR**.

In formulating this plan due diligence has been exercised for organizing street vending activity in Brown field and Green field areas of the city.

## **Objective of the Plan:**

Introducing orderly placement of the street vendors; to the extent possible, in same area, from where they are carrying on their business, with minimum hindrance to the flow of traffic, both vehicular and pedestrian.

Steps undertaken for formulation of the Plan:

# 1. The details obtained from the Survey of street vending activity under the provisions of section 38 (1) of the Act

Relevant data about ward wise number of vendors and their exact location are transposed on a city level map.

#### AS PER THE STREET VENDORS (PROTECTION OF LIVELIHOOD AND REGULATION OF STREET VENDING) ACT, 2014

The survey referred to above has been carried out as provided under the sub-section 1 of section 13 of the Street Vending Rules made under the Act in a transparent fashion and with a consultative approach. The findings of the survey are contained in the Annexure-1.

## 2. Two important tools used for working out the vending plan:

For effecting and orderly placement of street vendors the plan has relied on two conceptual tools mentioned in the scheme framed under the Street Vending Act have been used namely

- Zoning of vending areas.
- Carrying capacity of the vending areas.

## 3. Zoning of Roads for Purpose of Organizing Street Vendors:

The Town Vending Committee has decided to categorize a street in its entirety or in stretches under any of the following three zones:

- No Vending Zone.
- Restricted Vending Zone.
- Restriction Free Vending Zone.

## I. No Vending Zone.

The following areas have been designated as no vending zones

- 50 meters from the entry and exist points of important government buildings, like State Secretariat, State Assembly, High court, District Collectorate, offices of District Panchayat, Municipal Corporation, buildings Municipality, Nagar Panchayat, Courts, Cantonment Board Fire Brigade stations etc.
- 50 meters from the entry and exit points of railway stations.
- 50 meters on both the sides of railway crossing falling within the city limits.
- 50 meters from the entry and exit points of bus terminus.
- No vending in the areas as enjoined in the relevant provisions of Ancient Monuments and Archaeological Sites and Remains Act 2010 and the State Archeological Monument Protection Act.
- The areas prohibited under the provisions of the Built Heritage Conservation Rules.
- 50 Meters from any crossing of two or more roads on all sides.

#### AS PER THE STREET VENDORS (PROTECTION OF LIVELIHOOD AND REGULATION OF STREET VENDING) ACT, 2014

- 20 Meters on both the sides from the entry and the exit of any educational institution.
- XYZ area which the state has prohibited from being used as vending space from the angle of security.
- No existing market or a natural market as identified under the survey has been included as a no-vending zone.
- Any other area which the Local Body in consultation with the Town Vending Committee considers fit to be included in the category of no vending zone.

## II. Restricted Vending Zone:

The restricted vending zones are mainly linked up with the road width, and the roads of the following description have been put in this category in the plan;

- a. No stationary vending is proposed on the roads having width equal to 3.5 meters having two way traffic. However, street vending can be allowed if any such roads are declared as no vehicular road, at any point of time.
- b. No Street vending is suggested for the roads having width between 6 meters to 9 meters. However, street vending can be allowed if such road is declared one way vehicular road.
- c. One side street vending is proposed on the roads having width between 12 meters to 24 meters.
- d. Both side vending has been suggested for the roads having width 30 meters and above.

# III. Remaining road stretches have been put under the category of restriction free vending zone:

Over and above the road stretches xyz open plots owned by the state / local body have been designated as restriction free vending zone.

## 4. Carrying Capacity of the areas inside the City:

The principles to decide the carrying capacity of any road where street vending is allowed is finalized by dividing the net available road stretch where the street vendors can be positioned by the space occupancy norm decided by the Town Vending Committee.

#### AS PER THE STREET VENDORS (PROTECTION OF LIVELIHOOD AND REGULATION OF STREET VENDING) ACT, 2014

## 5. Space Occupancy Norm for Street Vending units:

The space requirement for street vending has been worked out in the following fashion.

- a minimum of 6 sq. mts area as 'vending area' shall be provided to each vendor/ hawker with dimension of 3 meter x 2 meter, where vendor can keep their push cart, goods, materials etc and also stand/sit along with it for business,
- (ii) passage of 1.0 meter width in front of stalls / push carts shall be reserved as 'extension' for consumers/ users to stand or buy the goods,
- (iii) a walkway / footpath of 1.0 / 2.0 meters width shall be provided for pedestrians in front of extension space depending on the width of the road,
- (iv) The carriageway has not been included in the vending space
- (v) Graphical representation of such area is shown in Annexure 3

## 6. Vending from Open Plots:

The Act provides for organizing the street vendors even in the open plots adjacent to the roads. The following criteria evolved by the Town Vending Committee have been accepted for positioning the street vendors on open plots.

- a minimum of 6 sq. mts area as 'vending area' have been provided to each vendor/ hawker with dimension of 3 meter x 2 meter, where vendor can keep their push cart, goods, materials etc and also stand/sit along with it for business,
- (ii) passage of 1.0 meter width in front of stalls / push carts have been reserved as 'extension' for consumers/ users to stand or buy the goods,
- (iii) a walkway of 1.0 meter width have been provided for pedestrians movement in between two lane of venders in the plot,

Graphical representation of such area is shown in Annexure 4

## 7. Net Space Availability for Organizing Street Vendors Activity:

The net space availability for the street vending area in the road stretches is worked out after deducting the no vending areas from the stretch. On the basis of the above criteria the carrying capacity of 77 road stretches in **PQR** in the different wards work out to be ward-1: (...)sq.m, ward-2: (...)sq.m ward-3: (...)sq.m ward-4: (...)sq.m etc. There is an additional area

#### AS PER THE STREET VENDORS (PROTECTION OF LIVELIHOOD AND REGULATION OF STREET VENDING) ACT, 2014

The plan has proposed to position the existing street vendors in a single file to the extent possible on these roads. The plan has also earmarked xyz places for public conveniences in the street vending areas and also identified the xyz spots for dumping waste near the street eateries.

# 8. Strategy to deal with Street Vendors who cannot be accommodated in the area for which the street vending plan has been done:

xyz number of the street vendors have found to be in excess of the numbers permissible under the carrying capacity calculations. In order to accommodate them as far as possible near about the old sites, attempts were made to find out small alcoves, niches, recesses pockets etc in the old area itself. As the result of this effort *xyz* pockets were identified and *xyz-abc* surplus vendors were accommodated there. The remaining *abc* vendors have been accommodated in the adjacent wards and some of them have been accommodated in suitable place in wards slightly away from the place from where they were carrying on their vending originally.

## 9. Principles for organizing Street Vending in Green field area:

The limits of the city of *PQR* have recently been extended to cover xyz surrounding villages. In the extended areas xyz industrial estates are likely to come up. No spatial plan for this area has been floated as yet. In consultation with the Planning Authority and Town Vending Committee a suggestion has been made to bring in a new road design with provisions for vending bays near any important institution or place likely to generate high footfall, parallel to the road but not on the carriage way or earmarked space for footpath.

# 10.Provision for Street Vending for the areas proximate to Neighbourhood Market:

In order to facilitate the ward wise vending of fruits and vegetables places have been earmarked in the different parts of the city.

#### AS PER THE STREET VENDORS (PROTECTION OF LIVELIHOOD AND REGULATION OF STREET VENDING) ACT, 2014

#### ANNEXURE - 1

### **Survey Findings**:

Street vendors		Ward 1	Ward 2	Ward 3	Ward 4
Mobile	No.				
Vendors	Area				
Stationary	No.				
Vendors	Area				
Total	No.				
	Area				

## Zone wise proposed position of Street Vendors in Ward no. 1:

Street Vendors	No Vending Zone	Restricted Vending Zone	Restriction Free Vending Zone
Mobile Vendors			
Stationary Vendors			
Total			

Proposed Position of Street Vendors as on \_\_\_\_\_ (insert date) standing in single file in Wards no. 1:

Street V	endors	No Vending Zone	Restricted Vending Zone	Restriction Free Vending Zone
Mobile Vendors	No.			
	Specific Area			
Stationary No. Vendors				
	Specific Area			
Total	No.			
	Specific Area			

## AS PER THE STREET VENDORS (PROTECTION OF LIVELIHOOD AND REGULATION OF STREET VENDING) ACT, 2014

# Proposed Position of Street Vendors as on \_\_\_\_ (insert date) standing in double file in Wards no. 1:

Street Vo	endors	No Vending Zone	Restricted Vending Zone	Restriction Free Vending Zone
Mobile Vendors No.				
	Specific Area			
Stationary No. Vendors				
	Specific Area			
Total	No.			
Specific Area				

#### AS PER THE STREET VENDORS (PROTECTION OF LIVELIHOOD AND REGULATION OF STREET VENDING) ACT, 2014

						(1)	N MTRS)							
Sr. No.	Width of road	Footpath	Street Vending	Service Road	Cycle Track	Carriage way	Central	Carriage way	Cycle Track	Service Road	Street Vending	Footpath	Vending Status	Conditionally allowed
NO.	Toau	(in mtrs)	space	Koau	Hack	way	verge	way	Hack	Koau	space		Status	
1	3.5	0.0	0.0	0.0	0.0	3.5	0.0	0.0	0.0	0.0	0.0	0.0	Not allowed	No vehicular
		0.0	3.5	0.0	0.0	0.0	0.0	0.0	0.0	0.0	0.0	0.0	Allowed	area
2	6.0	0.0	0.0	0.0	0.0	3.0	0.0	3.0	0.0	0.0	0.0	0.0	Not allowed	
		0.0	3.0	0.0	0.0	0.0	0.0	3.0	0.0	0.0	0.0	0.0	Allowed	One way road
3	9.0	1.0	0.0	0.0	0.0	3.5	0.0	3.5	0.0	0.0	0.0	1.0	Not allowed	
		1.0	3.0	0.0	0.0	0.0	0.5	3.5	0.0	0.0	0.0	1.0	Allowed	One way road
4	12.0	1.0	3.0	0.0	0.0	3.5	0.0	3.5	0.0	0.0	0.0	1.0	Allowed	One side
5	15.0	1.0	3.0	0.0	0.0	5.0	0.0	5.0	0.0	0.0	0.0	1.0	Allowed	One side
6	18.0	1.0	3.0	0.0	0.0	6.0	1.0	6.0	0.0	0.0	0.0	1.0	Allowed	One side
7	24.0	1.5	3.0	0.0	0.0	8.5	1.0	8.5	0.0	0.0	0.0	1.5	Allowed	One side
		1.0	3.0	0.0	0.0	7.5	1.0	7.5	0.0	0.0	3.0	1.0	Allowed	Both sides
8	30.0	1.5	3.0	0.0	1.0	9.0	1.0	9.0	1.0	0.0	3.0	1.5	Allowed	Both sides
9	36.0	2.0	3.0	0.0	1.5	11.0	1.0	11.0	1.5	0.0	3.0	2.0	Allowed	Both sides
10	40.0	2.0	3.0	0.0	1.5	13.0	1.0	13.0	1.5	0.0	3.0	2.0	Allowed	Both sides
11	60.0	3.0	4.0	5.0	2.0	15.0	2.0	15.0	2.0	5.0	4.0	3.0	Allowed	Both sides

#### ANNEXURE -2 [SEE GUIDELINE 9(2) AND 10(4)] ROAD DESIGNING WITH STREET VENDING SPACE

Note : These calculations are subject to approval of traffic division for carrying capacity of vehicular traffic

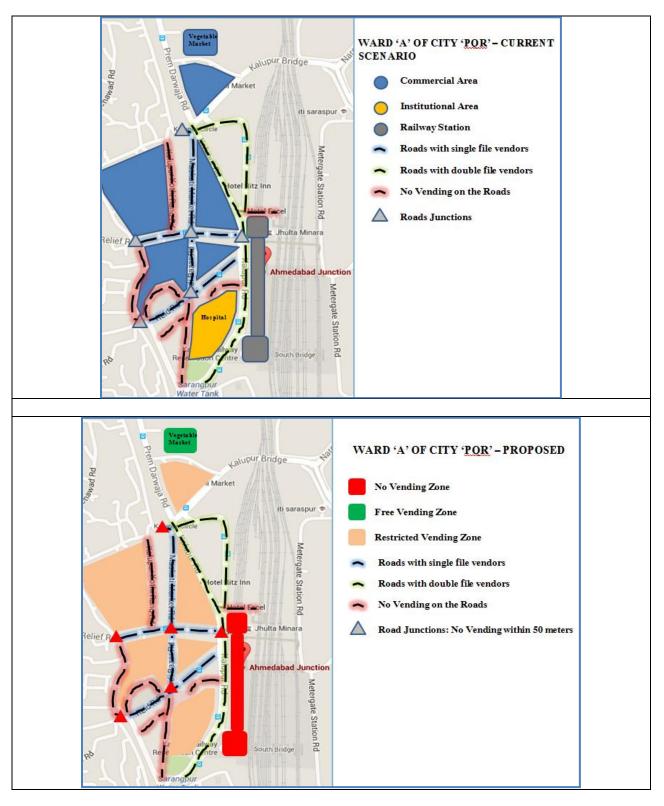
For two lane traffic minimum 7 mtrs is required for carrying traffic

Minimum Area available for street vending - 3.0 mtrs

Minimum space requirement for pedestrian movements - 1.0 mtr

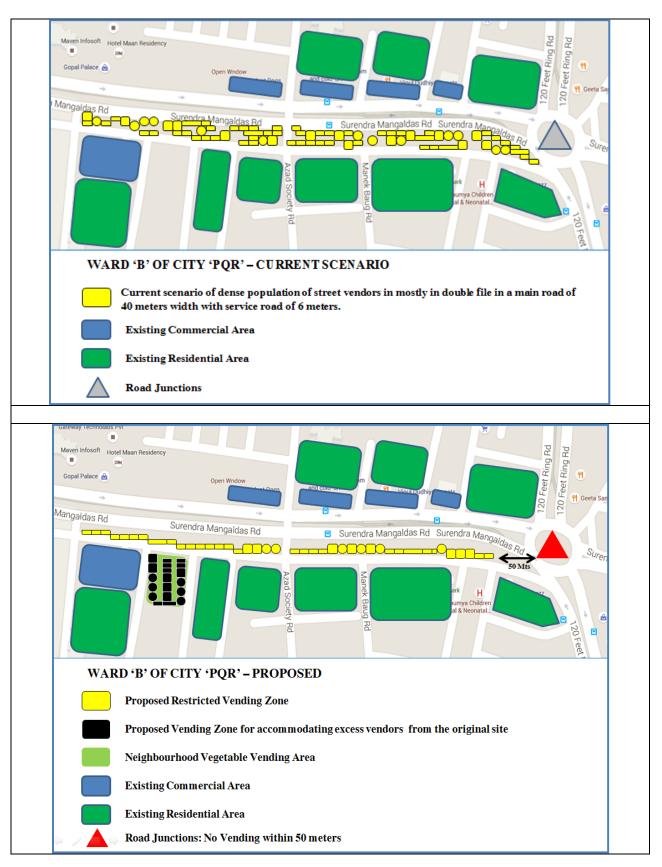
8 PRUDA- ALL INDIA INSTITUTE OF LOCAL SELF-GOVERNMENT (AIILSG), AHMEDABAD

#### AS PER THE STREET VENDORS (PROTECTION OF LIVELIHOOD AND REGULATION OF STREET VENDING) ACT, 2014

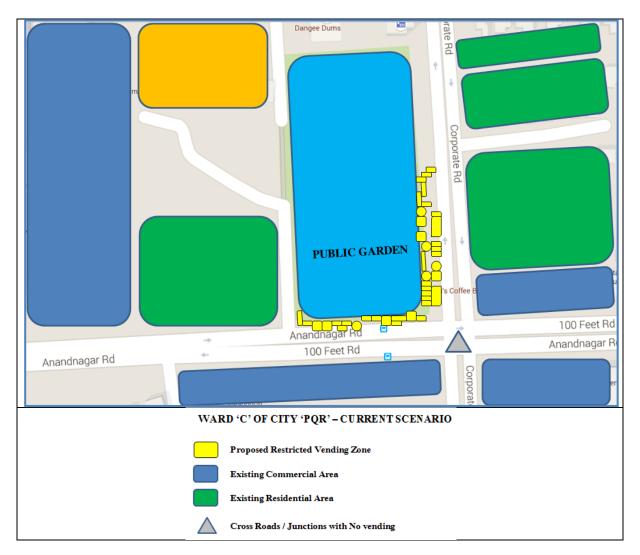


#### LAYOUTS

#### AS PER THE STREET VENDORS (PROTECTION OF LIVELIHOOD AND REGULATION OF STREET VENDING) ACT, 2014



AS PER THE STREET VENDORS (PROTECTION OF LIVELIHOOD AND REGULATION OF STREET VENDING) ACT, 2014



AS PER THE STREET VENDORS (PROTECTION OF LIVELIHOOD AND REGULATION OF STREET VENDING) ACT, 2014

